Chapter 5 - Natural Vegetation and Wildlife

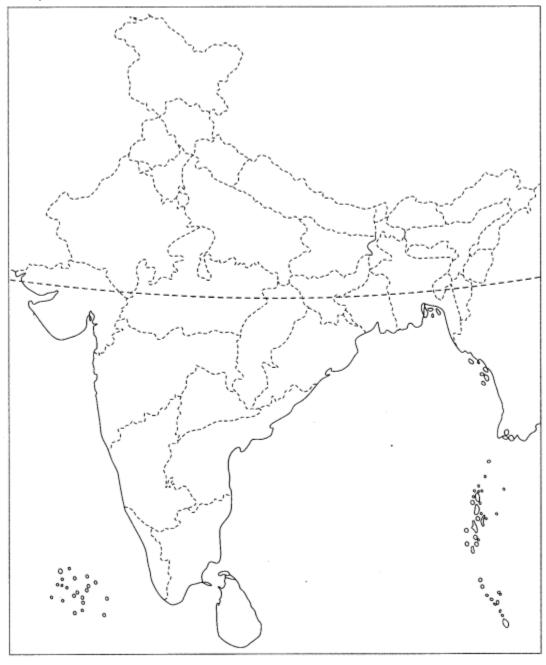
INDIA: Natural Vegetation

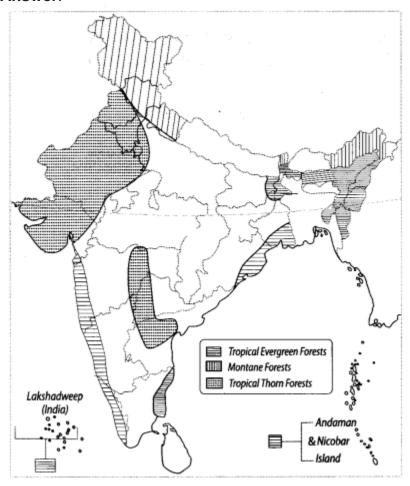
Natural vegetation in India includes Tropical Evergreen Forests, Tropical Deciduous Forests, Montane Forests, Mangrove Forests and Tropical Thorn Forests. This map

shows the natural vegetation of India. 72° 76* 80° 68°E 96°E 88° 92° - 36°N 36°N INDIA Natural Vegetation PAKISTAN 32° -CHINA (Tibet) 28* BHUTAN BANGLADESH Tropic of Cancer - 20° 20° Bay of Bengal - 16° Tropical Evergreen Forests Tropical Deciduous Forests 20° Montane Forests Mangrove Forests - 12° Tropical Thorn Forests 12° Andaman & Nicobar Islands (India) 600 km (India) 8°N Sri 0 Lanka 76° 84° 92°E 72°E

Question 1.

Locate and label the following items on the given map
1 Tropical Evergreen Forests
2 Montane Forests
3 Tropical Thorn Forests

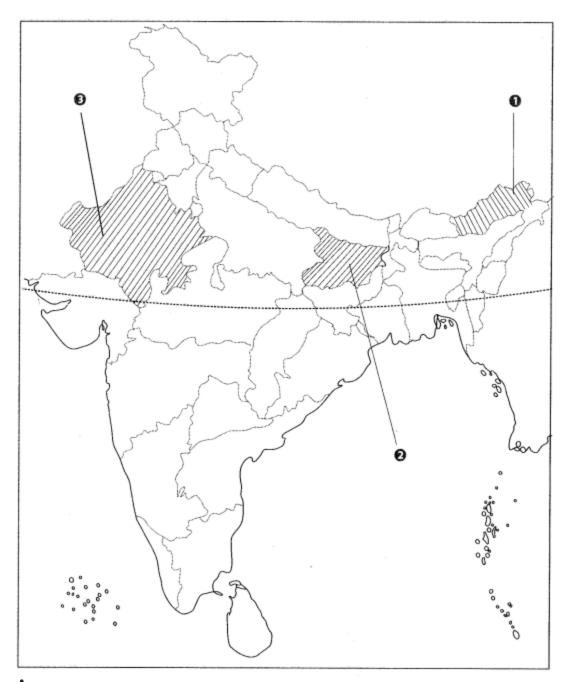


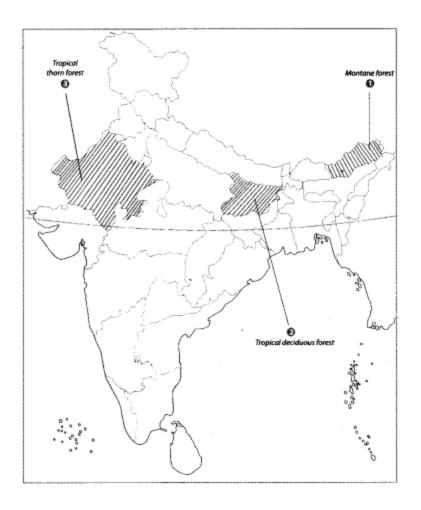


Question 2.

Features are marked by numbers in the given political map of India, Identify these features with the help of the following information and write their correct names on the lines marked in the map.

- 1 A type of vegetation
- 2 A type of vegetation
- 3 A type of vegetation





INDIA: Wildlife Sanctuaries, Bird Sanctuaries and National Parks

India is home to several fabulous wildlife sanctuaries, bird sanctuaries and national parks, which makes this country a nature lover's paradise. The map shows the major

wildlife sanctuaries, bird sanctuaries and national parks of India. 68°E 72° 76° 80* 92° 96°E - 36°N 36°N INDIA Dachigam Wildlife Reserves — 32° 32° PAKISTAN CHINA Rajaji (Tibet) Corbett – 28° NEPAL Nam Dapha Dudhwa BHUTAN Keoladeo Ghana Ranthambhor Chandra Prabha 🛦 Kèibul Lamjao BANGLADESH 24° Rajgir Wild ASS Sanctuary Tropic of Cancer Kanha 🛦 60 1 June ▲ Pench Simlipal MYANMAR Tadoba Sanjay Gandhi 20° Chandaka Arabian Kawal Sea Dampara **Bay of Bengal** Pocharam Eturnagaram

Question 3.

72°E

(India)

-- 16°

— 12°

-8°N

Features are marked by numbers in the given political map of India. Identify these features with the help of the following information and write their correct names on the lines marked in the map.

OCEAN

84°

ú

Guindy

Sri

Lanka

Vedanthangal

Wildlife Sanctuary

200

88°

Bird Sanctuary National Park

> Andaman & Nicobar (India)

> > 600 km

92°E

20°

12°

1 A bird sanctuary in Tamil Nadu.

Dandeli

Periyar

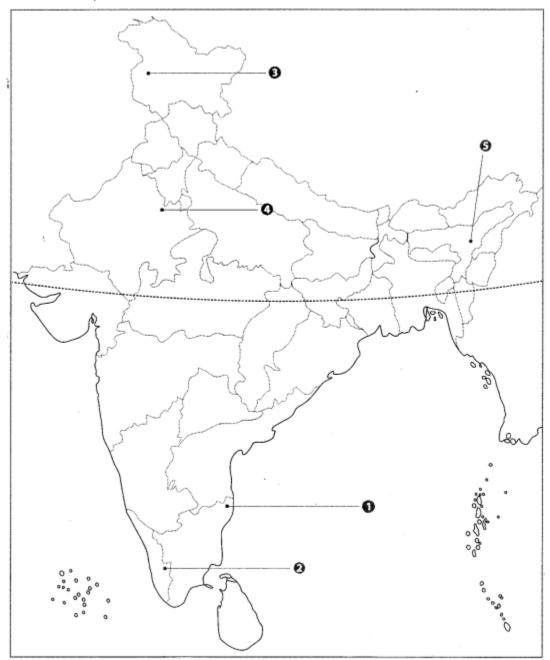
76"

▲ Nagarhole

☆ Bandipur B Mudumalai

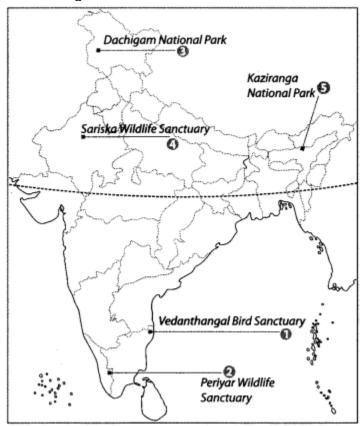
Ranganathittu

- 2 A wildlife sanctuary in Kerala.
- 3 A national park in Jammu and Kashmir.
- 4 A wildlife sanctuary in Rajasthan.
- 5 A national park in Asom.



- 1. Vedanthangal Bird Sanctuary
- 2. Periyar Wildkfe Sanctuary
- 3. Dachigam National Park
- 4. Sariska Wildlife Sanctuary

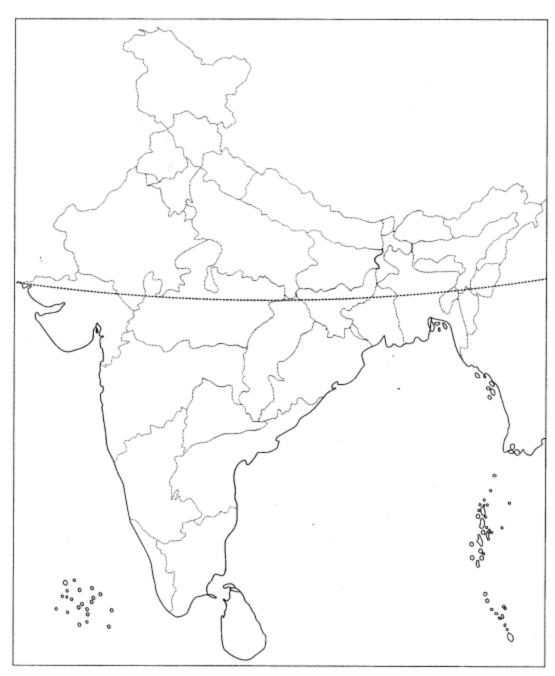
5. Kaziranga National Park

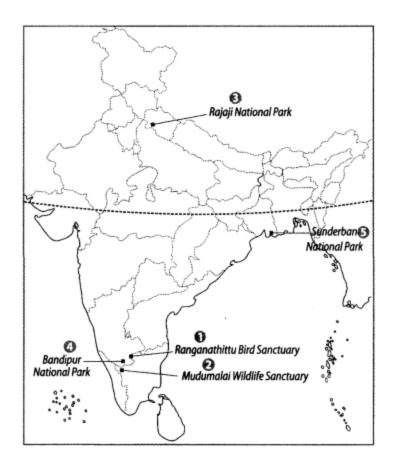


Question 4.

Locate and label the following items on the given map

- 1 Ranganathittu Bird Sanctuary.
- 2 Mudumalai Wildlife Sanctuary.
- 3 Rajaji National Park
- 4 Bandipur National Park.
- 5 Sunderban National Park.

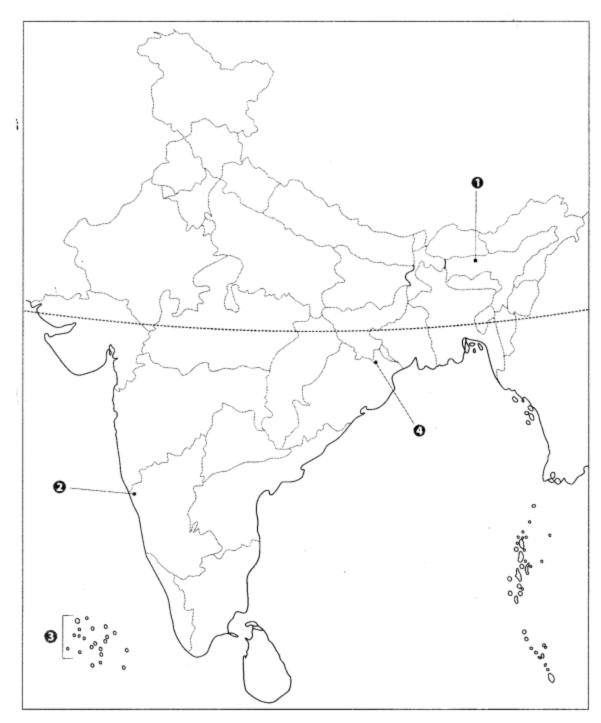


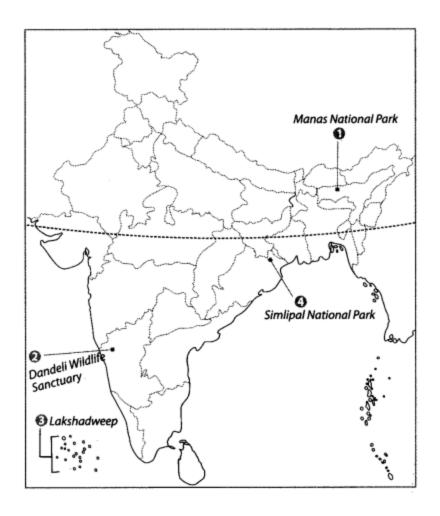


Question 5.

Features are Marked by numbers in the political map of India. Identify these features with the help of the following information and write their correct names on the lines marked in the map.

- 1 A National Park.
- 2 A Wildlife Sanctuary.
- 3 The least populous Linion Territory of India.
- 4 National Park in Odisha.





Question 6.

Locate and label the following items on the given map with appropriate symbols.

- 1 The State having the highest literacy rate.
- 2 Shivpuri National Park
- ${\bf 3}$ The State having the lowest literacy rate
- 4 Kanha National Park

